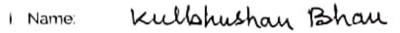


Back to the Village Report

(Format to be filled up by the Reporting Officer during

his/her two day visit to the Gram Panchayat)

A) DETAILS OF REPORTING OFFICER:



- Asst. Ex Engineer Designation:
- III. Department/place of posting: PWD (RGB) Sub-Div. Billawan IV. Mobile No: 9419194977
- Kulbhushaubhau 19@ gmail. com v. Email Id:

Kathua

- vi. Home District:
- vi. Home District: Jammu vii. Dates of visit: 20/21/22/23/24/25/26/27-June 2019

B) LOCATIONAL DETAILS OF GRAM PANCHAYAT;

- Name of the Gram Panchayat (GP):
- Local Government Directory (LGD) code of the GP:

(To be sourced from Rural Development Department/ by DC)

- Mahanpur iii. Name of CD Block:
- lv. Name of Tehsil: Mahanpur
- v. Name of District:

C) PANCHAYAT PROFILE:

Name(s) of revenue villages in the Gram Panchayat:

2.

5

- 1 Chunera
- 4


3

CHUNERA

- ii. No. of hamlets in the GP: 07
- iii. No. of households in the GP: 290
- iv. Population (approx) of the GP: 1700
- v. Significant geographical feature of the GP (hilly/ kandi/ plain):
- vi. Key natural resources of the GP (forest/ water bodies/ minerals/ others/ None)



D) KEY AMENITIES IN THE GRAM PANCHAYAT: 1 STATUS OF ROADS: i. Whether Gram Panchayat is connected with road (Yes/Ha) ii. If yes, type of existing road connecting to GP (Tick one) Welack topped/ Hetalled/ Shingled/ For - mather b) Romarks Condition of mad is grad iii. Condition of existing road connecting to GP(Tick one) a) Good/ Average/ Dilapidated b) Romarks Iv. General condition of internal roads/ link roads inside the GP(Tick one) a) Good/ Average/ Dilapidated/ No internal roads as the area is hilly b) Romarks All weather wel v Unconnected habitations having population of 250 or more souls (with name) a) Number b) Namos- W Kethi (1) Adhat (111) Chur (11) Draman (1) Parote Mohalla vi Requirement of/ need for construction/ up-gradation of roads/ bridges/ culverts lwith name/ length (Max_03 works)] Name of the road/ bridge/ culvert_Approx_Length in Kms/ Mtrs 1 Noushera to chunca via kothi ward. Length = 4.00 km 2 chunche to Adhat via Simply roddlingth = 6.00 km 3 Marakhad to chur would - Longth - 3. as kin 2. DRINKING WATER / WATER BODIES: i. Source of drinking water (Tick as many as needed) a) Tapped Water/ Tube well/ Dug well / Natural Source (spring, natlah, bowli river)/ Hand Kimp b) Others (please specify) Bowli



- b. New schemes needed/ required (Max 3, give details)
 - 1 Naadu Nallah water Supply scheme 2. Khad Nallah Naandi water spling sch_ 3.
- c Upgradation of existing schemes required (name of scheme with nature of upgradation required):
 - 1 Simpti Chunene water Somphy Scheme 2 Local Bowlies - & Aprios 3 Sumptantes - 14 Nos -

Water bodies in the GP (Numbers):

		Water bodies in the Gram Panchayat			
S. No	Type of water body	Totai number	Maintained	Regulring conservation/ restoration	
1	Ponds	07	02	05	
2	Springs/ Bowlis	08	03	05-	
3	Wells	01	-	01	
4	Any other (specify)				

3. POWER SUPPLY:

i. Are all hamlets connected with power supply. Yes/Ne-

il. Hamlets not having power connectivity:

a) Number_ NIL

b) Names- (i) ______ (ii) _____ (iii) _____(iv) _____(v) _____(v)

iii. Overall availability of daily power supply:

· · · · ·	Overanderent	
	During winter	During summer
	a. 0-6 hrs	a. o-6 hrs
	, b. 6-12 hrs	5-12 hrs
	\$ 12-18 hrs	c. 12-18 hrs
	d. 18-24 hrs	d. 18-24 hrs
iv.	Number of transformers	in the Gram Panchayat: 05
	Approximate number of	transformers damaged during the year.
vi.	Average time taken by P	DD for repair of damaged transformer
	and a free day.	Coop month / More than one month
	b. Remarks:	love transformers required
vil.	General assessment abo	

During winter	During summer
a. Good	a. Good
Average	b. Average
c. Below Average	c. Below Average

viii. Registration of domestic consumers with PDD (approx.) (tick one):

0-50%, 50-75%, 75-95%, 95-99.9%, 100%

ix. Percentage of households metered: 10 %

- x. Are there any instances where trees are being used for supporting HT/LT line conductor, Yes No
 - a) If yes, requirement of approximate number of additional poles:
 - b) Are there any critical loose wiring/ conductors which are threat to human life Yes/ No
 - c) Any additional transformer/ upgradation of facility required

Number 24 Details Koth word we & word N-D, word no- Da upper Naand ward No-6 4. HEALTH:

Sub-Centre:

I. Number of Sub Centres in the Gram Panchayat: _2[Total number of sanctioned posts (including NHM): $\sigma m{y}$ ii. iii. Total number of posts filled up (including NHM); 03 Iv. Are medicines available in Sub Centres: Yes/ No Remarks: Immunization of children done negularily sub-centre is weeking in Private Rented building need a gost rendeling. L Whether PHC is available within the Gram Panchayat: Yes/ No ii. If no, distance (in Kms) of nearest PHC from the Gram Panchayat: _ &_ Kms If PHC is available within the Gram Panchayat: a) Whether housed in govt or rented building: Govt/ Rented b) In case of Govt building, additional requirement of accommodation, if any, ----c) Deficiency of critical medical equipments, if any: ______ d) Actual number of doctors attending the patients in the PHC: _____ Vacancy: e) Are adequate medicines available in PHC: Yes/ No f) Availability of ambulance in the PHC: Yes/ No g) Whether power supply backup is available in the PHC: Yes/ No/ Non Functional h) Whether separate toilet facility is available in the PHC for females. Yes/ $\ensuremath{\text{No}}\xspace$ Non-functional Whether lab facility is available in the PHC: Yes/ No j) Whether institutional deliverios are conducted in the PHC Yes/ No

 General Health Parameters: Distance to the nearest secondary health institution (District Hospital/ Sub-district Hospital/ Community Health Centre) from the Gram Panchayat 3 Kms Institutional deliveries percentage (approx): 29% Whether the pregnant women are aware of the routine Antenatal Care (ANC) checkups Yes/ 155 INote: A pregnant lody is required to get of ANCs during her pregnancy/ Whether pregnant women are receiving Rs 1400/- under Janani Suraksha Yojna USY) at the time of delivery in govt health institutions: On time/ Delayed/ Never Whether pregnant women/ sick infants are getting free treatment under Janani Shishu Suraksha Karyakaram USSO in govt health institutions Yes/ 155 Mode of transport for ferrying patients, especially pregnant women, to the nearby hospital (in case of non-availability of ambutance):	
Note: As per immunisation schedule, a child is to be immunised at birth (BCG/OPV-0, Hepatilis	
BL after oG weeks (OPV-1. Pentavalent-11. after 10 weeks (OPV-2. Pentavalent-21. after 14 weeks	
(OPV-3, Pentavalent-3, IPV), at the age of 09 months (Measles Rubella (MR)-1, Vitamin A1) and	
between 16-24 months (Measles Rubella (MR)-2, Vitamin A2, OPV Booster, DTP-14 Booster))	
vii. Whether children are being screened/ examined in Anganwadi Centres by the team of	
doctors and paramedics under Rashtriya Bal Swasthiya Karyakaram (RBSK): Yes/ N o	
Month in which last screening done: Jan/ Eeb/ Mar/ Apr/ May/ June/ Other	
ix. Whether children are being screened/ examined in schools by the team of doctors	
and paramedics under RBSK. Yes/ Ho	
Month in which last screening done: Jan/ Ech/ Mar/ Apr/ May/ June/ Other	

- seer of children in the GP identified during screening for any defects at birth, deficiencies, diseases and developmental delays including disability. ND- (NO)
- xi. How many of them have been referred to higher institutions for treatment: $M\dot{\mu}$ (No)
- General awareness about the Ayushman Bharat Programme/ Golden Insurance Card: Poor/ Good/ Very Good
 - a. Has anybody in the GP availed benefit under Ayushman Bharat Programme
 - b. If yes, satisfaction level: Poor/ Good/ Very Good
- xiii. No. of infant (0-1 year age) deaths in the GP during last year (January, 2018 to December, 2018): JVIL_ (approx.)
- xiv. No. of maternal deaths (during pregnancy period or within 42 days of delivery) In the GP during last year (January, 2018 to December, 2018): __NIL (approx)
- xv. Overall satisfaction level about the performance of ASHA workers among the locals. Poor/ Good/ Very Good

Remarks Needs more Asha workers as the area is hilly.

xvi. Any requirements pertaining to health sector (please give details- maximum 03). 1. Nound up quadation of Sub-centre to PHC level 2 Building for existing End-centre of the centre is working 3 from a hented building

5. EDUCATION:

14

Facilities available in PS	PS 1	PS 2	PS 3	PS 4
Name of Primary school	"Ehura	GPS chalas	eps ikothi	-
Building (Govt/ rented)	Gort.	Govt.	Gort	~

	PS 1	PS 2	P5 3	PS 4
Facilities available in PS		22	15	-
Enrolment	24		02	_
	62	. 02		
No. of teachers available	5	5	5	
No of operational classes		03	63	-
No of classrooms available	03		NID	1 -
Compound wall (Yes/ No)	NO	No	ND	-
Toilet facility available (Yes/ No)	yes	yes	yes	
	No	No	Nu	
Drinking water facility (Yes/ No)	yes	yes	yes	-
MDM served regularly (Yes/ No) Duality of food served (Poor/	Good	Good	Goval	_
Good/ Very Good)				
Condition of the connecting road	Average	average	anuage	-

IL No. of Middle Schools in GP NIL

Facilities available in MS	MS 1	MS 2	MS 3
Name of Middle school			
Building (Govt/ rented)			
Enrolment			
No. of teachers available			
No. of operational classes			
lo. of classrooms available			
ompound wall (Yes/ No)			
oilet facility available (Yes/ No)			

Facilities available in MS	MS 1	MS z	MS 3
Separate toilet (acility for girls (Yes/ No/ NA)			
Drinking water facility (Yes/ No)			
Playground available (Yes/ No)			
MDM served regularly (Yes/ No)			
Duality of food served (Poor/ Average/			
Good/ Very Good)			
Condition of the connecting road (good/			
average/dilapidated)			

No. of High Schools in the Gram Panchayat 01

16

Facilities available in HS	HS 1	HS 2	
Name of High school	GHS Chunera	-	
Building (Govt/ rented)	-Govt.	_	
Encolment	142	-	
No. of teachers available	(4	-	
No. of operational classes	08		
No. of classrooms available	10		
Compound wall (Yes/ No)	yes	-	
Toilet facility available (Yes/ No)	eay	-	

Facilities available in HS	H5 1	HS 2
	yee	-
Separate toilet facility for girls (Yes/ No/ NA)	No	-
Drinking water facility (Yes/ No)	yes	-
Playground available (Yes/ No)	yes	-
Electricity available (Yes/ No) Computer facility available (Yes/ No)	yes	_
Condition of Science Laboratory (Poor/ Good/ Very Good)	Poor	-
Condition of the connecting road (good/ average/ dilapidated)	Good	

iv. In case Primary School is not available in the Gram Panchayat, distance to the nearest

17

PS: _3_Kms

Mode of transport: On foot/ Public bus/ Other vehicle

v. In case Middle School is not available in the Gram Panchayat, distance to the nearest

MS: 4 Kms

Mode of transport: On fool/ Public bus/ Other vehicle

vi. In case High School is not available in the Gram Panchayat, distance to the nearest HS: ____Kms

Mode of transport: On foot/ Public bus/ Other vehicle

vii. Distance of nearest Higher Secondary school from Gram Panchayat 🚅 Kms

Mode of transport. On foot/ Public bus/ Other vehicle

- viii. Condition of the road connecting HSS (please specify) _______.
- ix. Distance of nearest College from Gram Panchayat _15_ Kms

Mode of transport: On foot/ Public bus/ Other vehicle

x. Private Schools in the Gram Panchayat, if any: (Number only)–Ni L ––

Primary School: _____ Middle School: _____ High School: _____

Why do parents prefer private schools for children

Is the Gram Panchayat aware that the MDM scheme shall be implemented through them: Yes/ No-

Any requirements pertaining to education sector (please give details- maximum 03). xīn

1 upgradation of High school to Hr. Sec. School level 2 upgroclation of Pry School Chalar to Middle School level. 3

6. ECONOMY/ LIVELIHOODS:

i. Primary source of livelihood

a Farming

b. Non-farming - Weaving/ Embroidery/ Carpentry/ others (please specify)

ii. Major agri crops grown in GP:

a Rabi (Winter Crops) b Kharif (Summer Crops)

iii. Major Horticulture Crops grown in GP: Apple/Walnut/Cherries/Mangoes/Bananas/

Others ______ Mangue._____ iv. Availability of fertilizer/ pesticides outlet in the GP: Yest No

v. Any organic fertilisers/ vermi-composting being used/ done by farmers' Nobody/

- Few/ Many/ All
- vi. Major source of irrigation (with %age):
 - NIL % a. Canal 5 % b Ponds NIL % c. Tube wells 20 % d. Springs SP.% e. Rainfed % (details) f Others
- vii. Whether rain water harvesting/ conservation measures are being adopted by the locals in the GP: Yes/No
- viii. If yes, number of water harvesting tanks in the GP: ____ (No.)
- ix. Coverage of soil health cards in GP: NIL-%
- Whether Crop Insurance Cards are being issued to the farmers in the GP

YEL NO (85 NOS)

- xi. Whether Panchayat has potential for: (specify details)
 - a Agriculture Wheat, Maize, Paddy (crop b. Horticulture Dronge, Mango, Lichi, Amla, (crop) c. Plantation Sagwan, poplar, Safedha (crop) d Dairy farming Co - operative Dairy (type) e. Animal Sheep Husbandry Cow, Buffelon, Sheep, goats, f. Horticulture _____ (crop) g. Fisheries/ Aquaculture _____ NIL (details) h. Silk (cocoons) Mulbary teres (details) Any other (please specify)
- xii. Do farmers sell agriculture/ horticulture/ other produce: Yes/ No

- xiii If yes, how is it sold: In organised market/ In unorganised market/ Wasted due to non-availability of any marketing facility
- Visits by agriculture extension officials to the GP. Regularly/ Sometimes/ Never/ xiv
- XV.
- Livestock population (approx. numbers) in the GP.
 - a Cattle 800 (Nos)
 - b Buffaloes 100 (Nos)
 - c. Sheep 500 (Nos.)
 - d Goat 2000 (Nos.)
 - e. Yak/ Mithun _ML_ (Nos)
 - Others (Details) (Nos)

- Total poultry population (in numbers) in the GP: ______ (Nos.) XVI.
- xvii. Nearest Veterinary Centre (distance from Panchayat Hq in Kms): _ @ &_ Kms
- xviii. Nearest Sheep Extension Centre (distance from Panchayat Hq): _______ Kms xix. Visits by veterinary extension officials to the GP; Regularly/ Sometimes/ Never/ Not Applicable
- xx. Average quantity of cow dung (in Kgs) produced per day in the GP. 1900 Kg How is the cow dung used: As fuel/ Manure/ vermin-composting/ Biogas/ Not used/ Any other use, plz specify _____Mannure_____
- xi Potential for skill activities/ traditional crafts specify details: _____NiL

xxii. Number of Self Help Groups active in the GP (Plz mention activities).

- - a Number NiL

b Activitios c Any problems being faced by the SHGs: _____ ----xxiii. Major cottage industries in GP (please specify) --- NiL---Persons engaged Activity/ Industry 1_____ (Male/ Female/ Both) 2_____ (Male/ Female/ Both) (Male/ Female/ Bolh) 4----- (Male/ Female/ Both) xxiv. Number of small enterprises/ industries/ shops/ others in the GP. Number _____ 05 _____ Employees: _____ NiL xxv. Please specify the activity in which small scale industrial units are mainly in: 1 Retailers day to day use itens 2 3 xxvi. Number of persons engaged in government service: _60 (approx. number) xxvii. Potential for village tourism: Pleasure/ Religious/ Historic/ Adventure/ Others (Please specify) Bhole Nath Mandir, and Bankhandi Mata xxviii. What can be done to promote tourism (if possible): Tourist Hut = 01 NO. for stay of tomists/visito xxix. Is there any public/ common/ forest/ waste land available in the GP for afforestation? If yes, approx, area: 100, Kanals

7. SPORTS

- Popular sports in the Gram Panchayat _____ Cricket and Volleyball
- ii. Number of playfields in the Gram Panchayat: _____(Nos.)
- iii. Whether the available playfields require further development: Yes/ No-

iv. In case no playfield is available, please indicate the availability of land for development of playfield in the GP (give details) Land Identified at Khabli-Multigala = 10 kanaly 8. LIBRARY:

i. Availability of Library in the GP. Vest No Suggestions for improvement <u>A Library may be established</u> in GP. i. If no, distance to the nearest library: <u>8</u> Kms

9. ENTERTAINMENT:

i. Source of recreation: Rural sports/ Festivals/ Melas/ Local Folk/ Artists/ Open air theatres/ Others, please specify

22

10. TELECOM CONNECTIVITY:

- i. Whether Mobile connectivity is available in all hamlets of the GP. Yes/No-
- ii. No. of hamlets not having mobile connectivity: <u>9.4</u> (Nos.)
- III. Name of service provider(s): BSNL/ Others ______ Aistel____ / None
- iv. If yes, quality of network: Very Good/ Average/ Pour
- v. Whether internet connectivity (2G/3G/4G) available: Yes/He-
- vi. Whether Doordarshan TV signal is available in the GP: Yes/ No
- vii. Availability of Common Service Centres: Yes No

11. BANKING (FINANCIAL INCLUSION):

- i. Whether banking facility available or not in the GP: Yes/No
- If yes, type (tick as many as needed): Post Office/ Branch/ Micro Branch/ Khidmat Centre
 - ii. Nearest ATM (in Kms): S. Jun
 - iii. Individuals (20-65 age) having Jan Dhan Accounts: Approx. 20_%

iv. Frequent mode of e-transaction by villagers: Due to Poor internet Connectinity a Credit/ Debit card: Yes/ No b. Net banking: Yes/ No c. Mobile wallet: Yes/ No d. Any other online payment mode: _________(details) v. General assessment about Direct Benefit Transfer (DBT) under various government schemes: Satisfied/ Net Satisfied Remarks _ villagers seconomended for two no. towers of tis a d Aretel: _____ vi. Key source of lending facility for agriculture, horticulture and allied activities: (tick as

many as needed) a KCC b. Bank loan c. Money Lender d. Family & friends Remarks: _____

12. HOUSING

- I Number of families who received financial assistance under Pradhan Mantri Awas Yojana (PMAY) for construction of houses during financial year 2018-19: <u>12</u> (Nos.)
- ii General assessment of beneficiaries who have availed assistance under PMAY in GP: Poor/ Salisfactory/ Good
- iii. Whether financial assistance under PMAY been provided: In time/ Delayed

iv. Any difficulty faced in availing financial assistance under PMAY, plz specify:

v. No of identified eligible households yet to be covered under PMAY. SO Nos.

13. SANITATION:

- General assessment of the visiting officer about the cleanliness in the Gram Panchayat: Poor/ Satisfactory/ Good
- ii. Availability of Community Sanitary Complexes in Halqa Panchayat: Ves/No
- iii. Whether maintained by public Yes/ No
- iv. Whether all households are having toilet facility: Yes/No (50)
- v. Whether toilet facility is being used by the locals: Yes/Ne
- vi. Is Open Defecation still prevalent in the Panchavat: Yes/Ne-
- vil. If yes, percentage of Open Defecation: 50.%

Reasons Dre to Paucity of waters, tolets couldn't were.

- viii. Any facility for Solid Waste Management existing in the Panchayat Yes/No
- ix. In case the facility of Solid Waste Management is not available, is the Panchayat willing to undertake the activity along with provision of land: Yes/No-

14. RURAL DEVELOPMENT AND PRI:

MGNREGA:

- I. Are job cards available with all eligible households: Yes/Ne-
- When were the job cards last verified: E45,2019 (Month)
- Are seven registers being maintained and verified: Yes/No-
- Has Social Audit Committee been formed in the GP: Yes/No-

v. In case no, was it constituted in the Gram Sabha meeting held in presence of the

visiting officer. Yes/No

vi Are Community Information Boards being installed on MGNREGA works: Yes/Ne-

Recommended to allow & JCB martine for Elw cutting of Internal lanes proads wpt 2070 as

Panchayatl Raj Institutions:

- I. Whether Gram Sabhas are being conducted regularly: Yes/Ne-
- ii. Whether women/ reserved category members of Gram Sabha do participate in the meetings: Yes/No-
- iii. Whether all departmental plans are being prepared in Gram Sabha: Yes/No.
- iv. Are the members of the GP aware about the funds received under 14th Finance Commission: Yes/No-

(Officer should read out amount in Gram Sabha and explain)

- v. Has 14th FC plan been prepared and approved by the Gram Sabha: Yes/ No-
- vi. Has Gram Panchayat Development Plan been prepared. Yes/ No-
- vii. Does Panchayal have a bank account: Yes/ No

Balance in the account: Rs

15. PUBLIC DISTRIBUTION SYSTEM FACILITY

- I. Whether PDS outlet available in the GP: Yes/No-
- ii. Whether supply of food grains is made available regularly: Yes/ No-
- iii. Quality of PDS grain: Poor/ Average/ Good/ Very Good
- iv. Whether PHH/ NPHH/ exclusion category list is displayed at the PDS outlet/ Panchayat Ghar, Yes/ No-
- v. Whether Rate list is displayed at the PDS outlet: Yes/ Novi. Whether PoS machine installed at PDS outlet: Yes/ Novii. Coverage of LPG connections under UJJWALA: Partially/ Futty Refills by UJJWALA users: Once in 1/2/3/4/5/6/months (approx)

16. WOMEN AND CHILD DEVELOPMENT

i. No. of Anganwadi Centres (AWCs) in the GP: _23 (Nos)

Demand of villagers = 3 No. Awes at Kothi, Naandi + Simp for more AWCS

25

- ii. Availability of nutrition items in the AWC: Always/ Net-regularly
- iii. Quality of food served to the children: Room Good
- iv. General Assessment about the performance of the AWC Poor/ Average/ Good v. Is the Panchayat aware that they shall be implementing the ICDS scheme now: Yes/
- vi. Whether Village Health and Nutrition Day (VH&ND) is being observed at AWC. Regularly/ Net regularly
- vil. General assessment about the performance of the services provided on Village Health & Nutrition Day: Poor/ Satisfactory/ Good
- viii. Has any lady received cash assistance of Rs 5000/- for her 1" issue under Pradhan Mantri Matru Vandana Yojana in the GP: Yes/ No-

17. PUBLIC TRANSPORT SYSTEM:


21:


- i. Is Panchayat connected by public transport: Yes/ No-Type: Bus/ Matador/ Sumo
 - ii. If yes, does it suffice the requirements of the GP: Yes/ No
- III. General problems related to public transport (if any) _ Duly one Manufor plies, No. of vehicles to be increased.

18. SKILL DEVELOPMENT:

- i. Is there any existing skill development programme/ institution operational in the Panchavat: Yes/ No
- li. Indicate particular sectors where there is demand for vocational training (Max. 05).

1 Serving Centre 2 Beaving Cantres Computer Cantre 4 Carpentary andre





 vi. If yes, whether said building is being properly maintained. Yes/ No
 vii. Number of major and critical projects/ works which are languishing for completion for more than three years (Ptz specify three major works, if any)
 Name of the work
 Department concerned
 1 Maio xood b. Ngrol Nz=3.
 PWD/ PHE/ Health/ School/ Other (Specify)
 2 Simphi water Supply Stheme
 Specify)
 3 ______ PWD/ PHE/ Health/ School/ Other (Specify)
 viii. Prevalence of drug menace in the GP. Nit/ Very Low/ High/ Very High
 ix Is there any unused government building in the GP which can be put to productive use (Ptz specify)

21 GOOD GOVERNANCE

- i. Public perception on:
 - a. Overall accessibility of departmental staff: Poor/ Good/ Very Good
 - b. Overall responsiveness of departmental staff: Poor/ Good/ Very Good
- ii. Best performing departments: a) RDD b) Health c) Education
- iii. Departments with most complaints against staff: a) Revenue b) Sociel welfers

iv. Any specific observation regarding any particular department.

E) GENERAL ASSESSMENT OF THE VISITING OFFICER: Main economic activities/ source of livelihood in the GP (Max. 05): Agriculture -Govt. Joks 2 Business in retails shop youts, sheeps, Come + Buffalows stitching at lotter hich can be used to improve economic conditions in the GP (Max. 05) Major potential areas w 1. Horticulture mille Dairy farm Co-op. Socie 29 Self Helf gerup for ladies 3. st cutting and stitching centre 4. By constructing causely to Irright the land for more produce Major problems confronting the people in the GP (Max. 05) m shortage of drinking water 1. link worde 2 Low voltage problem 3. wild animals leaponds will anim 4. Monkeys destroying againtture produce 5.

IV Urgent public requirements in order of prionty (Max. 07): 1. completion of water supply schemes 2 Construction of internal village coads 3. Improvem f of voltage by Providing new transformers a wild life deptt. may be esked for shifting of leaponds. 5. Shifting of monkeys to other forest area 6. Construction of lanes and derains 7. Widow pension, old age pension, disabilities pension v Any major complaint brought to notice Bifurcation of Ration cards. Overall assessment of visit (Public Services): Please mention best practices, if any, observed ٧I Public Services are upto the satisfaction of the villagens, Overall assessment of visit (Panchayat Functioning): VII The people of village are happly with the schemes of the Contrad head some additional facilities, Signature of the visiting officer Name: Kulbhushan Bhau

30